

LEGEND

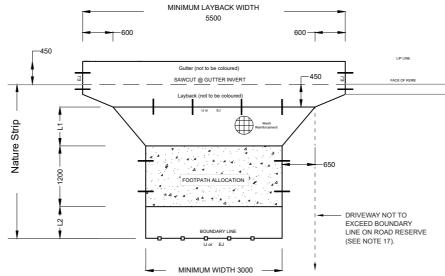
NOTES:

STANDARD RESIDENTIAL DRIVEWAY AND FOOTPATH CROSSINGS WITH WINGS

IJ - Isolation Joint

EJ - Expansion Joint

X =GUTTER INVERT TO BOUNDARY WIDTH in mm	L1	L2
2740	790	300
3050	1100	300
3350	1400	300 _
3660	1400	610
4570	1400	1520

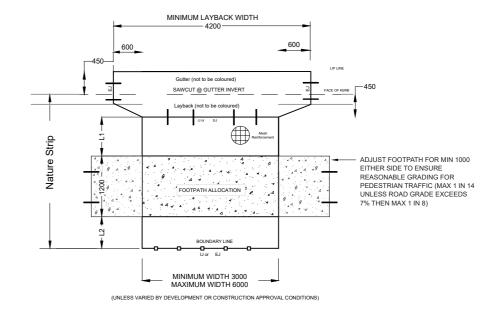


(UNLESS VARIED BY DEVELOPMENT OR CONSTRUCTION APPROVAL CONDITIONS)

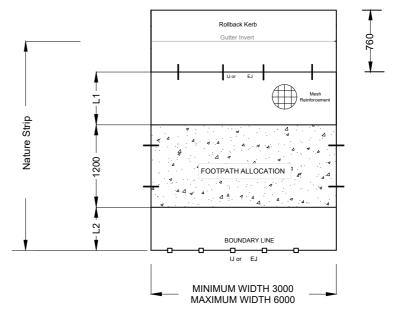
1. DRIVEWAY THICKNESS IS TO BE A MINIMUM 150mm SL72 STEEL MESH REINFORCED. INDUSTRIAL AND COMMERCIAL CROSSINGS MUST BE ENGINEER DESIGNED FOR EXPECTED TRAFFIC LOADS.

- 2. FOOTPATH SECTION AND VERGE PROFILE TO VARY WHERE NECESSARY TO MATCH COMPLETED DRIVEWAY. EARTHWORKS ADJOINING COMPLETED DRIVEWAY AND FOOTPATH MUST BE COMPACTED TO A FLUSH FINISH WITHOUT TRIP HAZARDS TO AVOID A PUBLIC SAFETY HAZARD.
- 3. CONCRETE SURFACE TOLERANCE TO BE ±5mm OVER 3m SECTIONS
- 4. CONCRETE N25 IN ACCORDANCE WITH AS1379 & AS3600
- 5. REINFORCEMENT MESH TO AS1304, 50mm TOP AND EDGE COVER, LAP MESH 250mm
- 6. EXPANSION JOINTS TO BE 10mm THICK, FULL DEPTH CLOSED CELL CROSS LINKED POLYETHYLENE FOAM (150kg/m), INSTALLATION TO MANUFACTURERS INSTRUCTIONS. EXPANSION JOINTS TO BE DOWELED. SEE PAGE 1 FOR TYPICAL DOWEL DETAIL.
- 7. MINIMUM LAYBACK WIDTH IS TO BE DRIVEWAY WIDTH + 1200mm (2 x 600mm).
- 8. AFTER EXCAVATION FOR DRIVEWAY HAS BEEN CARRIED OUT ALL SOFT, YIELDING OR OTHER UNSUITABLE AREAS OF SUBGRADE MUST BE REPLACED WITH SOUND MATERIAL AND COMPACTED.
- 9. FOR RESIDENTIAL DRIVEWAYS A MINIMUM OF 50mm COMPACTED ROAD BASE LAYER IS TO BE PROVIDED. FOR INDUSTRIAL, COMMERCIAL AND DEVELOPMENTS WITH HIGH TRAFFIC LOADS, BASE AND DRIVEWAY IS TO BE ENGINEER DESIGNED.
- 10. A ROAD OPENING PERMIT UNDER SECTION 138 OF THE ROADS ACT MUST BE OBTAINED FROM COUNCIL. SEEK APPROVAL OF LOCATION AND LEVELS PRIOR TO EXCAVATION.
- 11. GRADE NOT TO EXCEED 1:8 WHERE DISABILITY ACCESS IS REQUIRED.
- 12. WHERE DRIVEWAY PROVIDES STACKED PARKING, A MAXIMUM GRADE & CROSSFALL OF 6.25% & 5% RESPECTIVELY ARE REQUIRED.
- 13. WHERE CONSTRUCTING DRIVEWAY/LAYBACK INTO EXISTING KERB, THE FOLLOWING DETAILS ARE TO BE ADHERED TO
 - SAW CUT IS TO BE CARRIED OUT AT INVERT OF GUTTER & AT BOTH ENDS OF LAYBACK WIDTH ACROSS KERB
 SAW CUT IS TO BE CARRIED OUT THROUGH DEPTH OF CONCRETE
 - SAW COT IS TO BE CARRIED OUT THROUGH DEPTH OF CONCR.
 EXISTING KERB (BARRIER & MOUNTABLE) IS TO BE REMOVED
 - EXISTING KERB (BARRIER & MOUNTABLE) IS TO BE REMOVED
 REPLACEMENT KERB TO HAVE DOWELLED EXPANSION JOINT AT EITHER END
 - LAYBACK MUST BE CONSTRUCTED OF PLAIN CONCRETE
 - RESTORE ANY DAMAGED BITUMEN.
- 14. LIP BETWEEN EDGE OF LAYBACK AND THE GUTTER OPTIONAL, MAX 35mm
- 15. ALL STEEL REINFORCEMENT IS TO COMPLY WITH AS 1302, AS 1303 & AS 1304.
- 16. ALL DIMENSIONS IN MILLIMETRES UNLESS STATED OTHERWISE
- 17. DRIVEWAY DISTANCE FROM INTER-ALLOTMENT BOUNDARY LINE IN THE ROAD RESERVE IS TO BE A MINIMUM OF 650MM TO ENSURE THE WING DOES NOT ENCROACH ONTO THE NEIGHBOURING PROPERTY.

STANDARD RESIDENTIAL DRIVEWAY AND FOOTPATH CROSSINGS WITHOUT WINGS

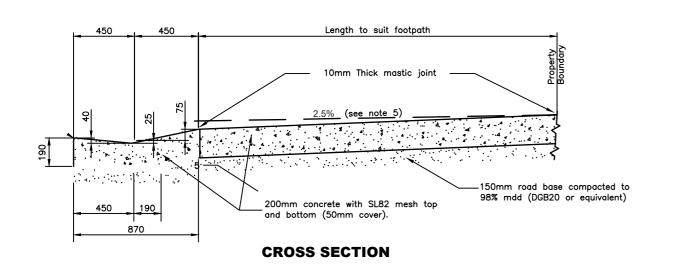


STANDARD RESIDENTIAL DRIVEWAY AND FOOTPATH CROSSINGS - ROLL TYPE KERB



(UNLESS VARIED BY DEVELOPMENT OR CONSTRUCTION APPROVAL CONDITIONS)

SCAL	LES	LIST OF REVISIONS REV. DATE OFFICER	AMENDMENT DETAILS	APPROVED - Manager Technical Ser	rvices	LOCATIONS SER	VICES LEGEND Gas: Gas:	11	ADMINISTRATION CENTRE SHELLHARBOUR CIVIC CENTRE	PLAN DETAILS	FILE:	REVISION
SURVEYEI OFFICER: DATE: SURVEY M		A 19/1/2019 BH B 17/06/2021 PW		DESIGNED: Patrick Walker DATE: 17/06/2021 DRAWN: Patrick Walker DATE: 17/06/2021	SEDIMENT AND EROSION CONTROL Provide sediment and erosion control measures in accordance with the Erosion & Sediment Control' guide by the NSW Office of Environment & Heritage	Services shown are those known to exist at date of design. Prior to commencement of excavation contact the relevant gas, electricity, water and telecommunications service providers, including the RMS, for most recent service locations and precautions that may be necessary	Flactricity:		76 CYGNET AVENUE (Cnr Cygnet & College Avenue) POSTAL ADDRESS Locked Bag 155 SHELLHARBOUR CITY CENTRE NSW 2529 PH: (02) 4221 6111 FAX: (02) 4221 6016 DX26402 SHELLHARBOUR CITY CENTRE	SCC STANDARD DRAWING VEHICLE CROSSING - RESIDENTIAL	PLAN No: ASD 201	SHEET:



NOTES:

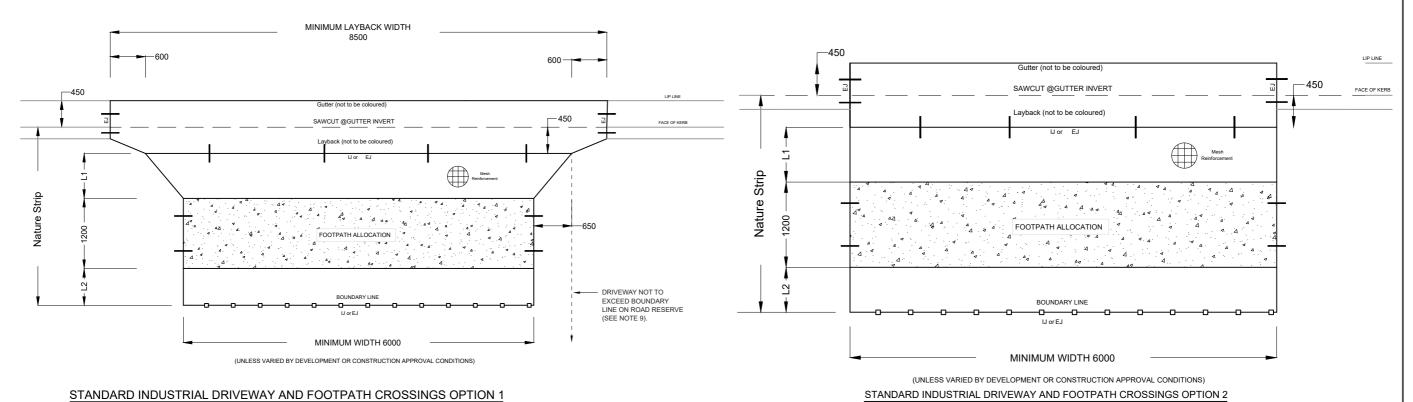
- 1. All dimensions in millimetres unless otherwise stated.
- 2. Concrete strength to be N32 at 28 days.
- 3. All edges to be shaped with an edging tool.
- 4. Joints to be placed at 4.0m to 6.0m centres.
- Variations to footpath crossfall to be approved by Council prior to construction.
- 6. Width of crossing as approved by Council to suit turning movement.7. Provision for services under slab to be investigated prior to
- construction.
- 8. Provide expansion joints at connections to kerbs and ramps.
- 9. Driveway distance from inter-allotment boundary line in the road reserve is to be a minimum of 650mm to ensure the wing does not encroach onto the neighbouring property.
- Where the new driveway is below or above ground level, the soil in the road reserve is to be battered or filled to the finished level of the driveway to prevent a trip hazard to pedestrians.
- Footpath thickness to be a minimum of 125mm with SL72 steel mesh reinforced in the road reserve.

LEGEND

IJ - Isolation Joint

EJ - Expansion Joint

FOOTPATH WIDTH	L1	L2
2740	790	300
3050	1100	300
3350	1400	300
3660	1400	610
4570	1400	1520
5490	1400	2440
6100	1400	3050



ADMINISTRATION CENTRE
HELLHARBOUR CIVIC CENTRE
76 CYGNET AVENUE
76 CYGNET AVENUE
POSTA COllege Avenue)
POSTA DE GESS
Leeland Dion (SE.
SCC STANDARD DRAWING

VEHICLE CROSSING - RESIDENTIAL

PLAN No: SHEET:

ASD 202

SCALES	LIST OF REVISIONS	AMENDMENT DETAILS	APPROVED - Manager Technical Ser	rvices
	REV. DATE OFFICERA19/12/2019BH		D	ATE:
SURVEYED	B 17/06/2021 PW			
OFFICER: DATE:			DESIGNED: Patrick Walker	SEDIMENT AND
SURVEY MARKS:			DATE: 17/06/2021	EROSION CONTROL Provide sediment and
0011121 111111110.			DATE. 1770072021	erosion control measures
			DRAWN: Patrick Walker	in accordance with the 'Erosion & Sediment Control'
			DATE: 17/06/2021	guide by the NSW Office of Environment & Heritage

LOCATIONS SERVICE	:5 LEGEND
Services shown are those known to exist at date of design. Prior to commencement of excavation contact the relevant gas, electricity, water and telecommunications service providers, including the RMS, for most recent service localions and precautions	tricity: E — — E — — — — — — — — — — — — — — —

Shellharbour city council

SHELLHARBOUR CIVIC CENTRE
76 CYGNET AVENUE
(Cnr Cygnet & College Avenue)

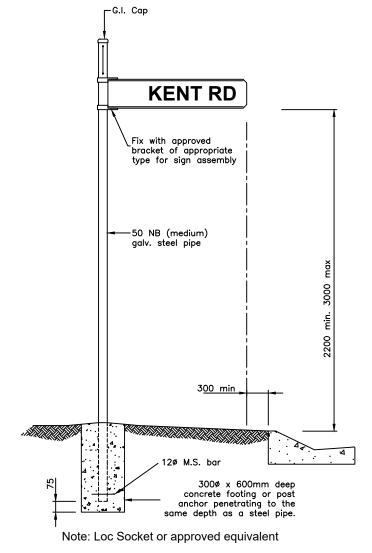
POSTAL ADDRESS
Locked Bag 155

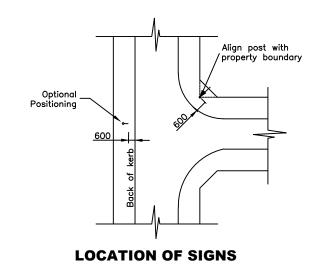
SHELLHARBOUR CITY CENTRE NSW 2529

PH: (02) 4221 6111

FAX: (02) 4221 6116


DX26402 SHELLHARBOUR CITY CENTRE





NOTES

- Lettering for street name to be standard road sign lettering, as set out in AS AS 1744.
- Street blades 500mm up to 800mm to utilise series D font. All signs that exceed 800mm to utilise series C font as set out in AS 1744 with appropriate letter spacing.
- 3. Dimensions, legend, background as per requirements of AS 1742.5, AS 1743 and AS 1744.
- Legend to be 100% opacity Black.
- Background Class 1 White retroflective sheeting of that class as defined by in AS/NZ 1906.1.
- Signs up to 1200mm in length to be constructed from 150mm x 6mm Aluminium sheet.
- Double direction top mounted street blade to be constructed from Extruded "I" beam Aluminium.
- 8. Sign to minimum length 500mm and a maximum length of 1200mm as set out in AS 1742.5.
- 9. Holes on sign to match 1-way (AL15 150mm) street blade mounting bracket.
- 10. Logo as per supplied.
- 11. Logo to be placed as per detail drawing and in conjunction AS 1742.5 with Appendix B. Located at support end, both sides. **Note:** lettering to be done as per general requirements and only include the logo if street name can be maintained with max sign length.
- 12. Bracket end to logo 70mm, between logo to street name 40mm, street name to sign end 20mm.
- 13. Street type abbreviation size to be half height as per AS1742.5.

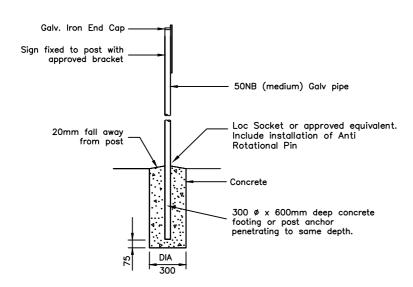


ELEVATION

Zi\Projects\2957 SHEL Shellharbour AUS-SPEC Subdivision Specifications\Standard Drawings\Working DWG files\xrefs\Goolagong CCT.JPG

DOUBLE DIRECTION TOP MOUNT SIGN

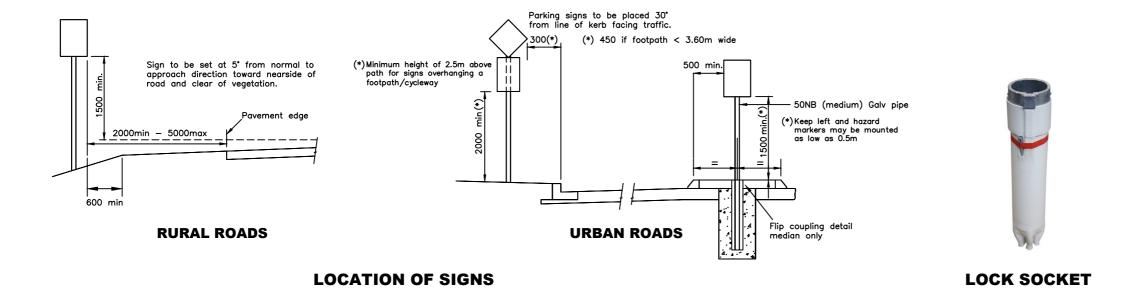
SCALES	LIST OF REVISIONS REV. DATE OFFICER	AMENDMENT DETAILS	APPROVED - Manager Technical Se	ervices	LOCATIONS	RVICES LEGEND Gas:	1.1	ADMINISTRATION CENTRE SHELLHARBOUR CIVIC CENTRE	PLAN DETAILS	FILE:	REVISION
SURVEYED OFFICER: DATE: SURVEY MARKS:	A. 1912/2019 BH. B 17/09/2021 PW.		DESIGNED: Patrick Walker DATE: 17/06/2021 DRAWN: Patrick Walker DATE: 17/06/2021	SEDIMENT AND EROSION CONTROL Provide sediment and erosion control measures in accordance with the 'Erosion & Sediment Control' guide by the NEW Office of Environment & Heritage	Services shown are those known to exist at date of design. Prior to commencement of excavation contact the relevant gas, electricity, water and telecommunications service providers, including the RMS, for most recent service locations and precautions that may be necessary	Electricity:	Shellharbour	76 CYGNET AVENUE (Chr Cygnet & College Avenue) POSTAL ADDRESS Locked Bag 155 SHELLHARBOUR CITY CENTRE NSW 2529 PH: (02) 4221 6111 FAX: (02) 4221 6016 DX26402 SHELLHARBOUR CITY CENTRE	STANDARD STREET SIGN INSTALLATION	PLAN No: ASD 203	SHEET:



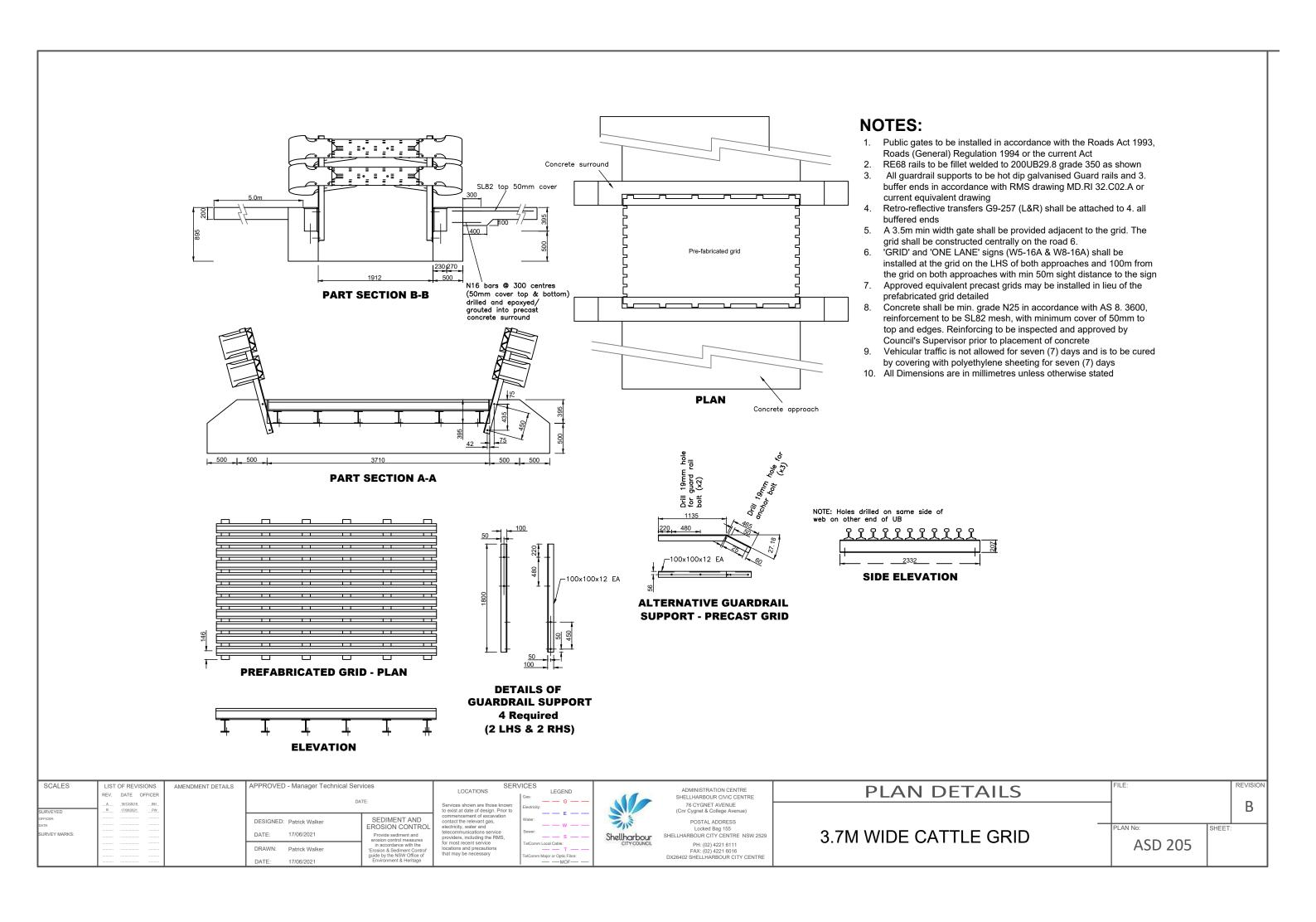
TYPICAL SIGN & FOOTING DETAIL (RURAL & URBAN ROADS)


NOTES:

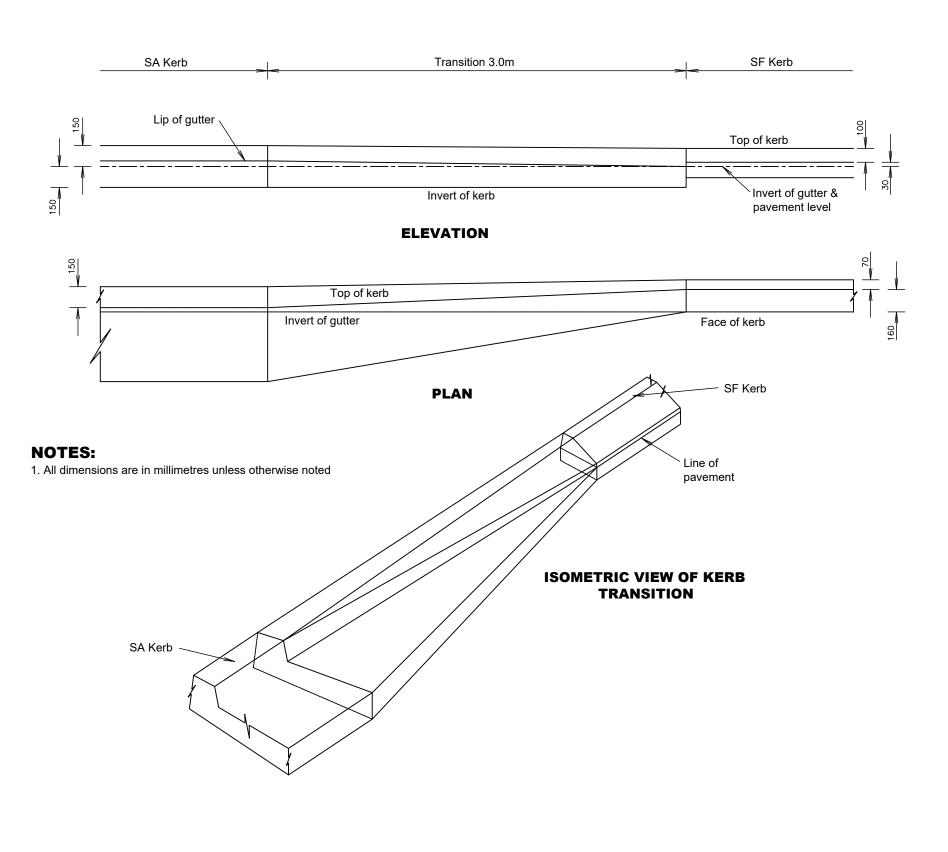
- All signs to be reflectorised Class 1 to AS1743 unless noted otherwise.
- All signs and sign post anchoring details are to be approved by Council prior to erection.
- 3. All signs shall be in accordance with the AS1742 Manual of Uniform Traffic Control Devices be adopted.
- 4. Signs shall be aluminium alloy not less than 2mm thick to AS 2848.
- Equivalent couplings of similar purpose may be used subject to Council approval.
- All pipes to be galvanised. Steel pipe to AS 1074. Galvanising to AS 1650.
- 7. Concrete minimum N25 in accordance with AS 3600.
- 8. All fasteners shall be Tamper / Vandal resistant.
- 9. Proprietary couplings shall be installed in accordance with manufacturers recommendations.
- 10. All dimensions in millimetres unless otherwise stated.



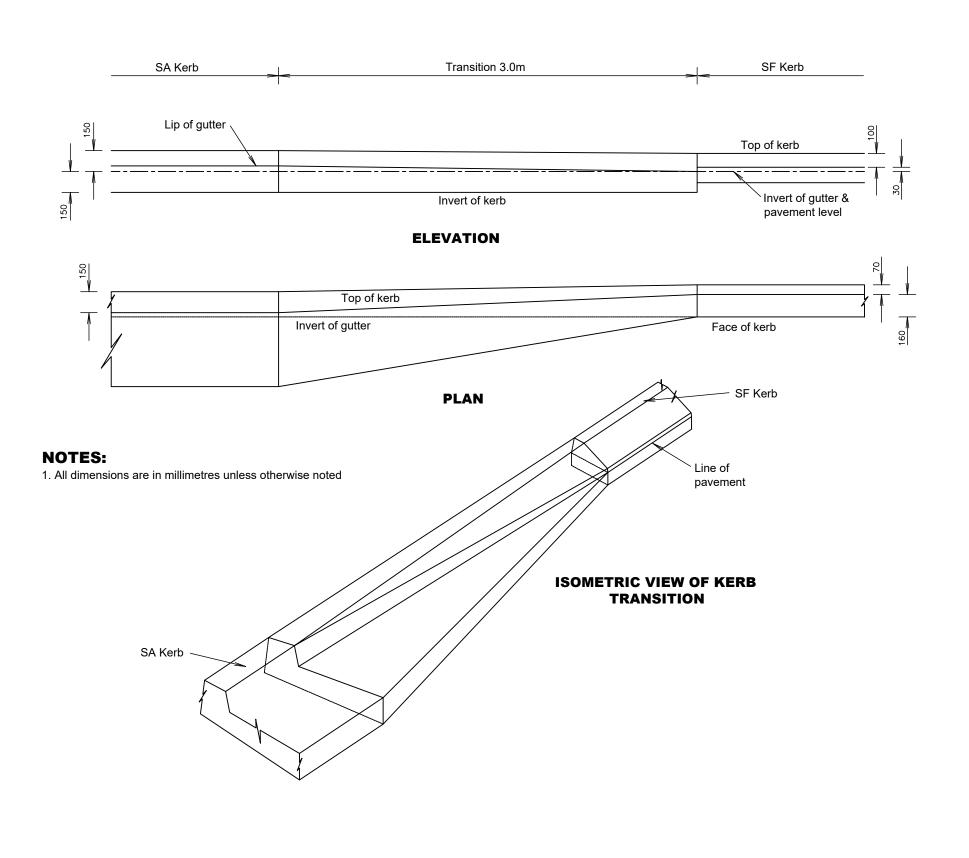
SCALES	LIST OF REVISIONS REV. DATE OFFICER	AMENDMENT DETAILS	APPROVED - Manager Technical S	Services DATE:	LOCATIONS	RVICES LEGEND Gas: Gas:	.11-	ADMINISTRATION CENTRE SHELLHARBOUR CIVIC CENTRE	PLAN DETAILS	FILE:	REVISION
SURVEYED OFFICER: DATE:	A 19/12/2019 BH B 17/06/2021 PW		DESIGNED: Patrick Walker	SEDIMENT AND EROSION CONTROL	Services shown are those known to exist at date of design. Prior to commencement of excavation contact the relevant gas, electricity, water and	Flactricity		76 CYGNET AVENUE (Cnr Cygnet & College Avenue) POSTAL ADDRESS Locked Bag 155	STANDARD RURAL SIGN	PLAN No:	B SHEET:
SURVEY MARKS:			DATE: 17/06/2021 DRAWN: Patrick Walker DATE: 17/06/2021	Provide sediment and erosion control measures in accordance with the "Erosion & Sediment Control" guide by the NSW Office of Environment & Heritage	telecommunications service providers, including the RMS, for most recent service locations and precautions that may be necessary	Sewer: S TelComm Local Cable: TelComm Major or Optic Fibre: MOF— MOF—	Shellharbour	SHELLHARBOUR CITY CENTRE NSW 2529 PH: (02) 4221 6111 FAX: (02) 4221 6016 DX26402 SHELLHARBOUR CITY CENTRE	INSTALLATION	ASD 204	



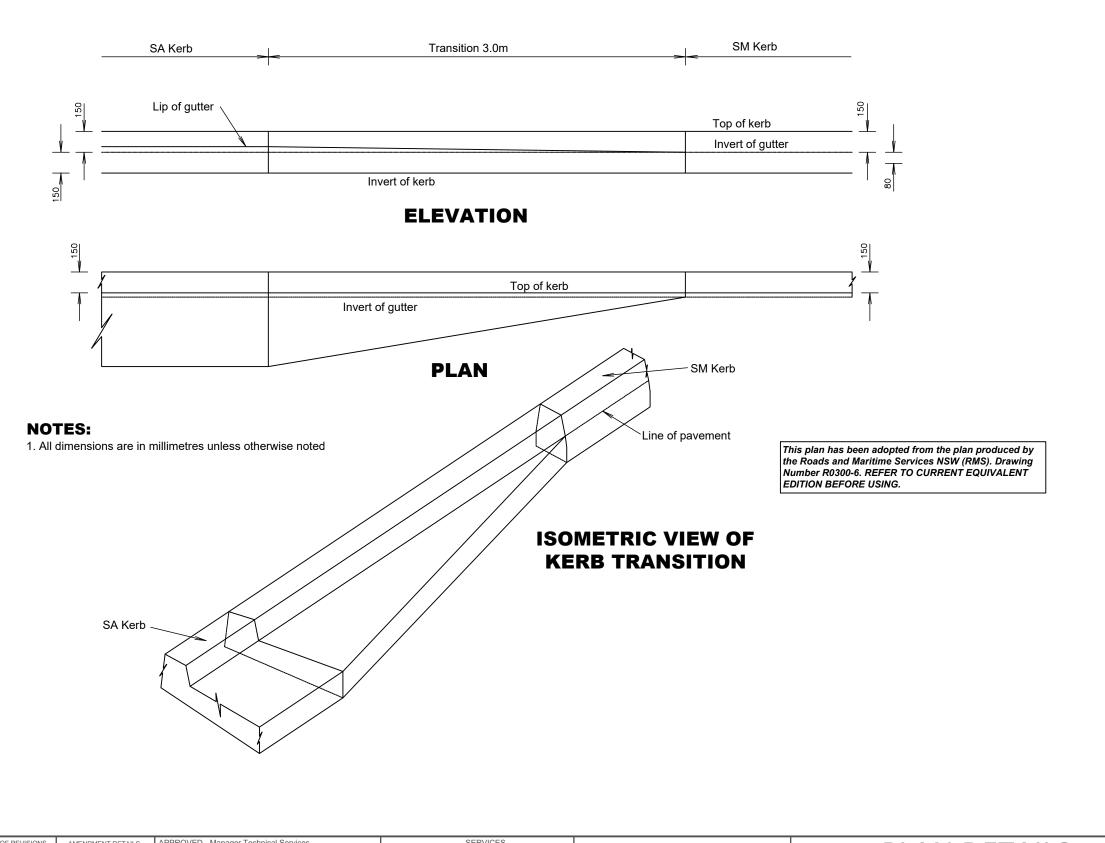




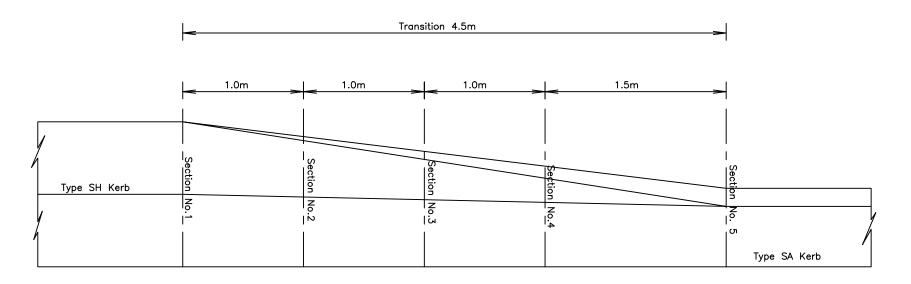
SCALES	LIST OF REVISIONS REV. DATE OFFICER	AMENDMENT DETAILS	APPROVED - Manager Technical Ser	vices	LOCATIONS	VICES LEGEND Gas: — — G — —	1110	ADMINISTRATION CENTRE SHELLHARBOUR CIVIC CENTRE	PLAN DETAILS	FILE:	REVISION
SURVEYED OFFICER: DATE: SURVEY MARKS:	A 1912/2019 BH B 17/06/2021 PW		DESIGNED: Patrick Walker DATE: 17/06/2021 DRAWN: Patrick Walker DATE: 17/06/2021	SEDIMENT AND EROSION CONTROL Provide sediment and erosion control measures in accordance with the 'Erosion & Sediment Control' guide by the NSW Office of Environment & Heritage	Services shown are those known to exist at date of design. Prior to commencement of excavation contact the relevant gas, electricity, water and telecommunications service providers, including the RMS, for most recent service locations and precautions that may be necessary	Electricity:	Shellharbour	76 CYGNET AVENUE (Chr Cygnet & College Avenue) POSTAL ADDRESS Locked Bag 155 SHELLHARBOUR CITY CENTRE NSW 2529 PH: (02) 4221 6111 FAX: (02) 4221 6016 DX26402 SHELLHARBOUR CITY CENTRE	KERB TRANSITION - TYPE SA KERB TO TYPE SF KERB	PLAN No: ASD 207	SHEET:



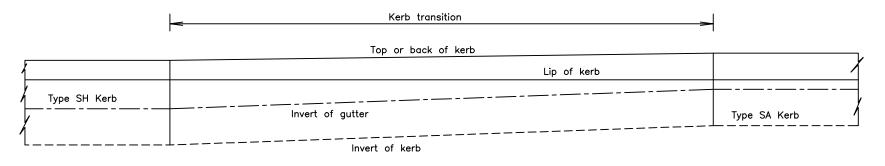
SCALES	REV. DATE OFFICER	AMENDMENT DETAILS	APPROVED - Manager Technical Se	DATE:	LOCATIONS	LEGEND Gas: G	.11-	ADMINISTRATION CENTRE SHELLHARBOUR CIVIC CENTRE	PLAN DETAILS	FILE:	REVISION	l
SURVEYED	A 19/12/2019 BH B 17/06/2021 PW				Services shown are those known to exist at date of design. Prior to commencement of excavation	Electricity:		76 CYGNET AVENUE (Cnr Cygnet & College Avenue)	LEDD TO ANOITION. TYPE OA KEDD TO		B	ı
DATE:			DESIGNED: Patrick Walker DATE: 17/06/2021	SEDIMENT AND EROSION CONTROL	contact the relevant gas, electricity, water and telecommunications service	Water: — — W — — — Sewer:	3/1/2	9	KERB TRANSITION - TYPE SA KERB TO	PLAN No:	SHEET:	1
SURVEY MARKS:				Provide sediment and erosion control measures in accordance with the	providers, including the RMS, for most recent service	— S — — TelComm Local Cable:	Shellharbour CITY COUNCIL	SHELLHARBOUR CITY CENTRE NSW 2529 PH: (02) 4221 6111	TYPE SM KERB	ASD 208		ı
			DRAWN: Patrick Walker DATE: 17/06/2021	'Erosion & Sediment Control' guide by the NSW Office of Environment & Heritage	that may be necessary	TelComm Major or Optic Fibre: — MOF— —		FAX: (02) 4221 6016 DX26402 SHELLHARBOUR CITY CENTRE				
									I			1



	SCALES	REV. DATE OFFICER	AMENDMENT DETAILS	APPROVED - Manager Technical Services DATE:	LOCATIONS Gas:	LEGEND	1110	ADMINISTRATION CENTRE SHELLHARBOUR CIVIC CENTRE	PLAN DETAILS	FILE.	R	
S o D	URVEYED FFICER: ATE: URVEY MARKS:	A 19/12/2019 BH B 17/08/2021 PW		DESIGNED: Patrick Walker DATE: 17/06/2021 DATE: 17/06/2021 SEDIMENT AN EROSION CON' Provide sediment ar erosion control measurement and provide sediment are provide sediment are provided to the provide sediment are provided to the provided sediment and provided to the provided sediment are provided to the provided sediment and provided to the provided sediment are provided to the provided to the provided to the provided sediment are provided to the prov	ROL electricity, water and telecommunications service Sew	ctricity: E	Shellharbour	76 CYGNET AVENUE (Cnr Cygnet & College Avenue) POSTAL ADDRESS Locked Bag 155 SHELLHARBOUR CITY CENTRE NSW 2529	KERB TRANSITION - TYPE SA KERB TO TYPE SE KERB	PLAN No:	SHEET:	$\frac{1}{2}$
				DRAWN: Patrick Walker in accordance with Erosion & Sediment C guide by the NSW Offi Environment & Herit	ntrol' locations and precautions	Comm Local Cable: T — T Comm Major or Optic Fibre: MOF — MOF	CITYCOUNCIL	PH: (02) 4221 6111 FAX: (02) 4221 6016 DX26402 SHELLHARBOUR CITY CENTRE	TO THE SE KERD	ASD 209		

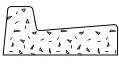


PLAN

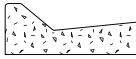


ELEVATION

This plan has been adopted from the plan produced by the Roads and Maritime Services NSW (RMS). Drawing Number R0300-09. REFER TO CURRENT EQUIVALENT EDITION BEFORE USING.



SECTION 5



SECTION 4



SECTION 3

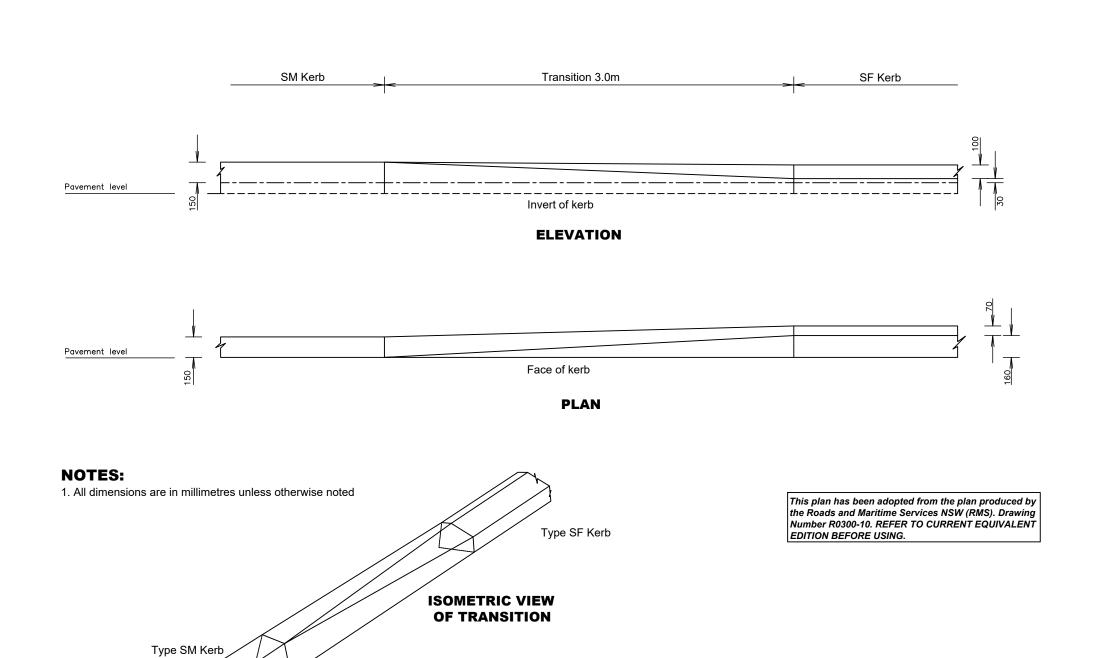


SECTION 2

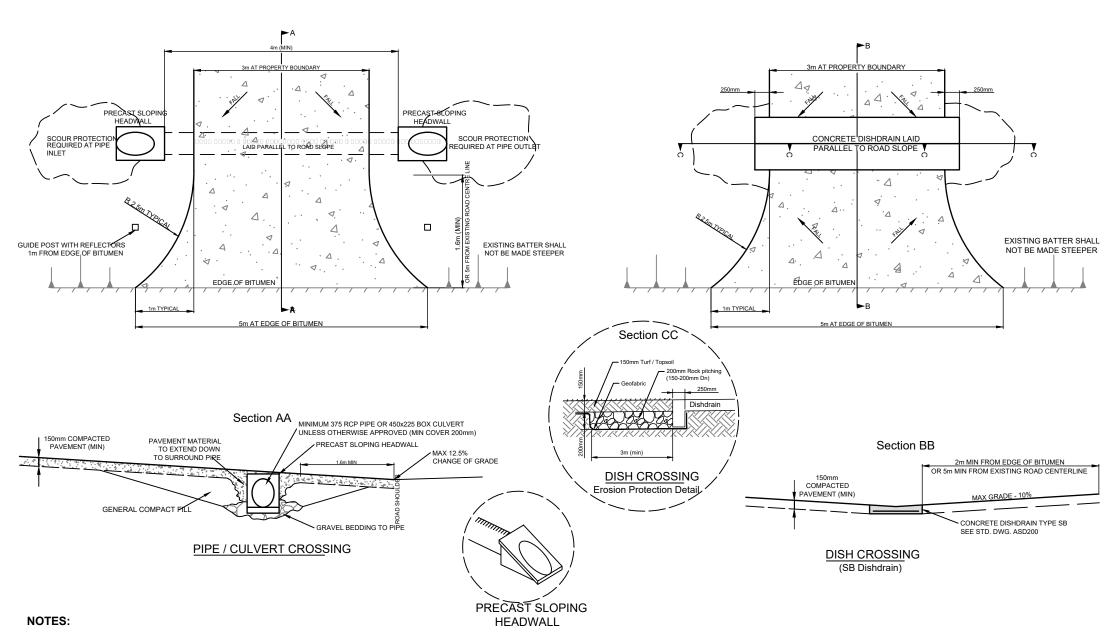


SECTION 1

SCALES	LIST OF REVISIONS REV. DATE OFFICER	AMENDMENT DETAILS	APPROVED - Manager Technical Se	ervices	LOCATIONS	RVICES LEGEND Gas: — — G — —	111-	ADMINISTRATION CENTRE SHELLHARBOUR CIVIC CENTRE	PLAN DETAILS	FILE:	REVISION
SURVEYED OFFICER: DATE: SURVEY MARKS:	A 1912/2019 BH. B 17/08/2021 PW		DESIGNED: Patrick Walker DATE: 17/06/2021	SEDIMENT AND EROSION CONTROL Provide sediment and erosion control measures in accordance with the	Services shown are those known to exist at date of design. Prior to commencement of excavation contact the relevant gas, electricity, water and telecommunications service providers, including the RMS, for most recent service	Electricity:	Shellharbour	76 CYGNET AVENUE (Cnr Cygnet & College Avenue) POSTAL ADDRESS Locked Bag 155 SHELLHARBOUR CITY CENTRE NSW 2529 PH: (02) 4221 6111	KERB TRANSITION - TYPE SH DRAIN TO TYPE SA KERB	PLAN No:	SHEET:
			DRAWN: Patrick Walker DATE: 17/06/2021	'Erosion & Sediment Control' guide by the NSW Office of Environment & Heritage	locations and precautions that may be necessary	— T — — T — — T — — T — — T — — T — — MOF — — — MOF — — —	77-71-71	FAX: (02) 4221 6016 DX26402 SHELLHARBOUR CITY CENTRE	TO THE SAIKEND	ASD 210	

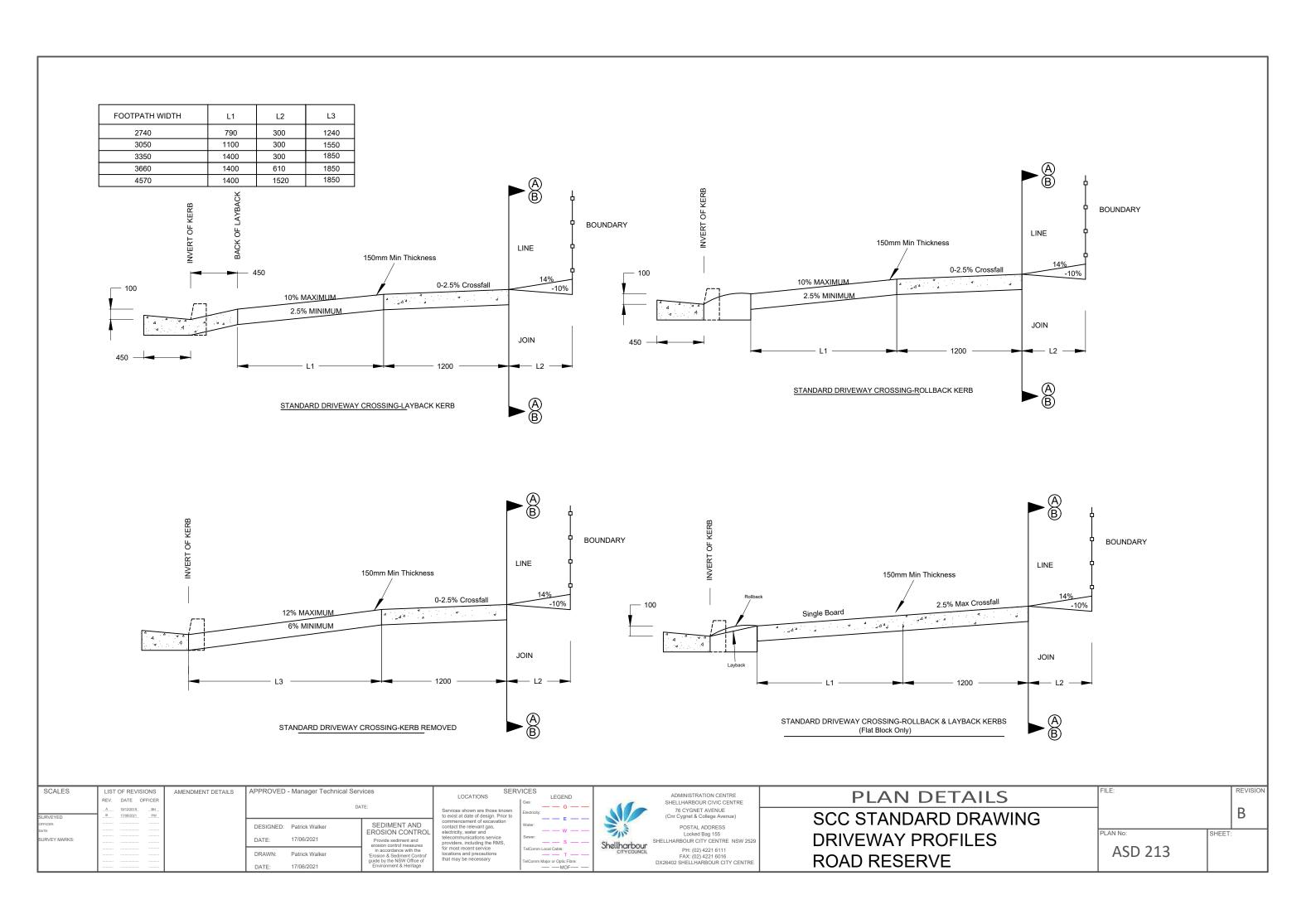


SCALES	LIST OF REVISIONS REV. DATE OFFICER	AMENDMENT DETAILS	APPROVED - Manager Technical Se	ervices DATE:	LOCATIONS	RVICES LEGEND Gas:	1110	ADMINISTRATION CENTRE SHELLHARBOUR CIVIC CENTRE	PLAN DETAILS	FILE:	REVISIO
SURVEYED OFFICER: DATE: SURVEY MARKS:	A. 19/12/2019 BH. B. 17/98/2021 P.W.		DESIGNED: Patrick Walker DATE: 17/06/2021 DRAWN: Patrick Walker DATE: 17/06/2021	SEDIMENT AND EROSION CONTROL Provide sediment and erosion control measures in accordance with the 'Erosion & Sediment Control' guide by the NSW Office of Environment & Heritage	Services shown are those known to exist at date of design. Prior to commencement of excavation contact the relevant gas, electricity, water and telecommunications service providers, including the RMS, for most recent service locations and precautions that may be necessary	Electricity:	Shellharbour city council	76 CYGNET AVENUE (Cnr Cygnet & College Avenue) POSTAL ADDRESS Locked Bag 155 SHELLHARBOUR CITY CENTRE NSW 2529 PH: (02) 4221 6111 FAX: (02) 4221 6016 DX26402 SHELLHARBOUR CITY CENTRE	KERN TRANSITION - TYPE SM DRAIN TO TYPE SF KERB	PLAN No: ASD 211	SHEET:

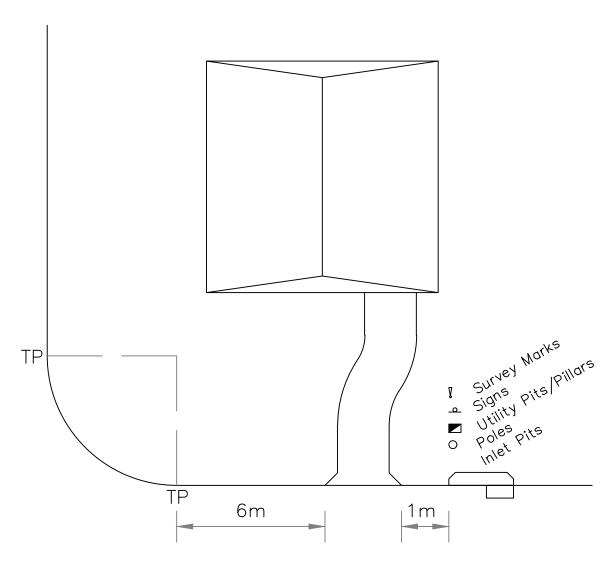


- 1. Maximum desirable longitudinal grade of 12%. Private access roads with longitudinal grade greater than 15% are to be sealed. Absolute maximum permissible grade is 25%.
- 2. Where the existing road is sealed the driveway is to be sealed to a minimum 3m within the property
- 3. For driveway change of grade greater than 12.5% provide 3.0m transition.
- 4. Driveway profiles are to conform to the requirements of AS 2890.1 Parking Facilities Off Street Car Parking.
- 5. All dimensions in millimetres unless otherwise noted.
- 6. Where standard designs cannot be implemented, eg. due to natural surface levels, low points in the road, etc, alternative design should be submitted to Council for consideration. Particular attention shall be made to ensure properties which are below the road level do not create a stormwater overland flow path.
- 7. Provide scour protection at pipe inlet & outlet.
- 8. Use appropriate pipe class for the situation

SCALES	LIST OF REVISIONS REV. DATE OFFICER	AMENDMENT DETAILS	APPROVED - Manager Technical Services		SERVICES LOCATIONS LEGEND Gas:	111-	ADMINISTRATION CENTRE SHELLHARBOUR CIVIC CENTRE	PLAN DETAILS	FILE:	REVISION	
SURVEYED OFFICER: DATE: SURVEY MARKS:	A 19/12/2019 BH B 17/06/2021 PW		DESIGNED: Patrick Walker DATE: 17/06/2021 DRAWN: Patrick Walker	SEDIMENT AND EROSION CONTROL Provide sediment and erosion control measures in accordance with the	Services shown are those known to exist at date of design. Prior to commencement of excavation contact the relevant gas, electricity, water and telecommunications service providers, including the RMS, for most recent service locations and precautions	Electricity:	Shellharbour	Locked Bag 155 SHELLHARBOUR CITY CENTRE NSW 2529 PH: (02) 4221 6111	RURAL DRIVEWAY CONSTRUCTION DETAILS	PLAN NO: ASD 212	SHEET:
			DATE: 17/06/2021	'Erosion & Sediment Control' guide by the NSW Office of Environment & Heritage	that may be necessary	TelComm Major or Optic Fibre: ———————————————————————————————————		FAX: (02) 4221 6016 DX26402 SHELLHARBOUR CITY CENTRE		ASD ZIZ	



Driveways minimum of 6m from tangent point of street curve (corner sites)



SCALES	LIST OF REVISIONS REV. DATE OFFICER	AMENDMENT DETAILS	APPROVED - Manager Technical Services		LOCATIONS SERVICES LEGEND		ADMINISTRATION CENTRE SHELLHARBOUR CIVIC CENTRE	PLAN DETAILS	FILE:	REVISION	
SURVEYED OFFICER:	A 19/12/2019 BH B 17/06/2021 PW			SEDIMENT AND	Services shown are those known to exist at date of design. Prior to commencement of excavation contact the relevant das.	Electricity: — E — — Water:		76 CYGNET AVENUE (Cnr Cygnet & College Avenue) POSTAL ADDRESS	SCC STANDARD DRAWING		B
DATE: SURVEY MARKS:			DATE: 17/06/2021	Provide sediment and erosion control measures	electricity, water and telecommunications service providers, including the RMS,	W Sewer: S	Shellharbour CITY COUNCIL	Locked Bag 155 SHELLHARBOUR CITY CENTRE NSW 2529	DRIVEWAY LOCATION ON	PLAN No:	SHEET:
			DRAWN: Patrick Walker DATE: 17/06/2021	in accordance with the	locations and precautions	TelComm Local Cable: — T — — T TelComm Major or Optic Fibre: — — MOF— —	CITYCOUNCIL	PH: (02) 4221 6111 FAX: (02) 4221 6016 DX26402 SHELLHARBOUR CITY CENTRE	CORNERS	ASD 214	